NATURAL DISASTERS

TENTH EDITION

PATRICK L. ABBOTT

Mc Graw Hill Education

Natural Disasters

TENTH EDITION

Patrick L. Abbott

San Diego State University





NATURAL DISASTERS, TENTH EDITION

Published by McGraw-Hill Education, 2 Penn Plaza, New York, NY 10121. Copyright © 2017 by McGraw-Hill Education. All rights reserved. Printed in the United States of America. No part of this publication may be reproduced or distributed in any form or by any means, or stored in a database or retrieval system, without the prior written consent of McGraw-Hill Education, including, but not limited to, in any network or other electronic storage or transmission, or broadcast for distance learning.

Some ancillaries, including electronic and print components, may not be available to customers outside the United States.

This book is printed on acid-free paper.

1 2 3 4 5 6 7 8 9 0 RMN/RMN 1 0 9 8 7 6

ISBN 978-0-07-802298-2 MHID 0-07-802298-3

Senior Vice President, Products & Markets: Kurt L. Strand Vice President, General Manager, Products & Markets: Marty Lange Vice President, Content Design & Delivery: Kimberly Meriwether David Managing Director: Thomas Timp Brand Manager: Michael R. Ivanov, PhD Director, Product Development: Rose Koos Product Developer: Jodi Rhomberg Executive Marketing Manager: Tamara Hodge Director of Development: Rose Koos Director, Content Design & Delivery: Linda Avenarius Program Manager: Lora Nevens Content Project Managers: Sherry Kane/Tammy Juran Buyer: Susan K. Culbertson Design: Keith McPherson/Tara McDermott/Egzon Shaqiri Content Licensing Specialists: DeAnna Dausener/Carrie K. Burger Cover Image: NASA's Goddard Space Flight Center and NASA Center for Climate Simulation Video and images courtesy of NASA/GSFC/William Putman Compositor: SPi Global Printer: R. R. Donnelley

All credits appearing on page or at the end of the book are considered to be an extension of the copyright page.

Library of Congress Cataloging-in-Publication Data

Abbott, Patrick L.
Natural disasters / Patrick L. Abbott, San Diego State University. – Tenth edition. pages cm
ISBN 978-0-07-802298-2 (alk. paper)
1. Natural disasters. I. Title.
GB5014.A24 2017
904'.5-dc23

2015025069

The Internet addresses listed in the text were accurate at the time of publication. The inclusion of a website does not indicate an endorsement by the authors or McGraw-Hill Education, and McGraw-Hill Education does not guarantee the accuracy of the information presented at these sites.

About the Author



Patrick L. Abbott Patrick Abbott is a native San Diegan. Pat earned his MA and PhD degrees in geology at the University of Texas at Austin. He benefited greatly from the depth and breadth of the faculty in the Department of Geological Sciences at Austin; this was extended by their requirement to take five additional graduate courses outside the department. Developing interests in many topics helped lead to writing this textbook.

Pat's research has concentrated on the Mesozoic and Cenozoic sedimentary rocks of the southwestern United States and northwestern Mexico. Studies have focused on reading the history stored within the rocks—depositional environments, provenance, paleoclimate, palinspastic reconstructions, and high-energy processes.

Pat has long been involved in presenting Earth knowledge to the public, primarily through TV news. He has produced award winning videos for TV broadcast. He was one of the main cast members in the TV series *The Real Gilligan's Island* on TBS, *Serial Killer Earth* on H2 (The History Channel 2), and *So You Think You'd Survive* on The Weather Channel. During part of each year, Pat works as a Smithsonian lecturer visiting all continents and oceans.

Brief Contents

Preface xiii

Prologue: Energy Flows 1

- 1 Natural Disasters and the Human Population 5
- 2 Internal Energy and Plate Tectonics 23
- 3 Earthquake Geology and Seismology 47
- 4 Plate Tectonics and Earthquakes 77
- 5 Earthquakes Throughout the United States and Canada 107
- 6 Volcanic Eruptions: Plate Tectonics and Magmas 141
- 7 Volcano Case Histories: Killer Events 171
- 8 Tsunami Versus Wind-Caused Waves 200
- 9 External Energy Fuels Weather and Climate 226
- 10 Tornadoes, Lightning, Heat, and Cold 248
- 11 Hurricanes 281
- **12** Climate Change 312
- **13** Floods 348
- 14 Fire 378
- 15 Mass Movements 407
- 16 Coastal Processes and Hazards 443
- 17 Impacts with Space Objects 455
- 18 The Great Dying Online*

Epilogue: Mass Extinctions 479

Glossary G-1

Credits C-1

Index I-1

*Available in expanded form as chapter 18 The Great Dyings

Contents

Preface xiii

Prologue: Energy Flows 1

Processes of Construction versus Destruction 3 Terms to Remember 4

CHAPTER 1

Natural Disasters and the Human Population 5

Great Natural Disasters 6 Human Fatalities and Economic Losses in Natural Disasters 6 The Role of Government in Natural-Disaster Death Totals 6 Human Responses to Disaster 8 Economic Losses From Natural Disasters 8 Natural Hazards 8 Popocatépetl Volcano, Mexico 10 Magnitude, Frequency, and Return Period 10 Role of Population Growth 11 Overview of Human Population 12 The Power of an Exponent on Growth 12 The Past 10,000 Years of Human History 12 The Human Population Today 13 Side Note: Interest Paid on Money: An Example of Exponential Growth 14 Future World Population 16 Demographic Transition 16 Urbanization and Earthquake Fatalities 17 Side Note: A Classic Disaster: Influenza (FLU) Pandemic of 1918 18 **Disease Pandemics** 18 Carrying Capacity 19 Summary 21; Terms to Remember 21; Questions for Review 22; Questions for Further Thought 22

CHAPTER 2

Internal Energy and Plate Tectonics 23

Origin of the Sun and Planets 24 Impact Origin of the Moon 25 Earth History 25

The Layered Earth 26

Side Note: Mother Earth 27 Behavior of Materials 27

Side Note: Volcanoes and the Origin of the Ocean, Atmosphere, and Life 28 Isostasy 28

Internal Sources of Energy 30 Impact Energy and Gravitational Energy 30 Radioactive Isotopes 30

In Greater Depth: Radioactive Isotopes 32 Age of Earth 32

In Greater Depth: Radioactivity Disasters 33 Plate Tectonics 33 Development of the Plate Tectonics Concept 34

In Greater Depth: Earth's Magnetic Field 36 Magnetization of Volcanic Rocks 37

The Grand Unifying Theory 43 How We Understand Earth 45 Uniformitarianism 45

Summary 45; Terms to Remember 46; Questions for Review 46; Questions for Further Thought 46

CHAPTER 3

Earthquake Geology and Seismology 47

A Classic Disaster: The Lisbon Earthquake of 1755 48

Understanding Earthquakes 49 Faults and Geologic Mapping 49 Types of Faults 51 Dip-Slip Faults 51 Strike-Slip Faults 52 Transform Faults 54 Development of Seismology 56 Waves 56 Seismic Waves 57 Body Waves 57 Seismic Waves and Earth's Interior 57 Surface Waves 57 Sound Waves and Seismic Waves 58 In Greater Depth: Seismic Waves from Nuclear Bomb Blasts Versus Earthquakes 60

Locating the Source of an Earthquake 60

Magnitude of Earthquakes 61

Richter Scale 61

Other Measures of Earthquake Size 63 Foreshocks, Mainshock, and Aftershocks 63 Magnitude, Fault-Rupture Length, and Seismic-Wave Frequencies 64

Ground Motion During Earthquakes 64

In Greater Depth: F = MA 65

Acceleration 65 Periods of Buildings and Responses of Foundations 65

In Greater Depth: What to Do Before and During an Earthquake 66 Earthquake Intensity—What We Feel During an Earthquake 66 Mercalli Scale Variables 68

A Case History of Mercalli Variables: The San Fernando Valley, California, Earthquake of 1971 68

Learning from the Past 71

Building in Earthquake Country 71 Shear Walls and Bracing 71 Retrofit Buildings, Bridges, and House Construction 72

Base Isolation 72

Summary 75; Terms to Remember 75; Questions for Review 75; Questions for Further Thought 76; Disaster Simulation Game 76

CHAPTER 4

Plate Tectonics and Earthquakes 77

Tectonic-Plate Edges and Earthquakes 78

Spreading-Center Earthquakes 79 Iceland 79 Red Sea and Gulf of Aden 80 Gulf of California 82 Convergent Zones and Earthquakes 83 Subduction-Zone Earthquakes 83 Japan, 2011: Stuck Segments of Subducting Plate 84 A Classic Disaster: The Tokyo Earthquake of 1923 85 Indonesia, 2004: One Earthquake Triggers Others 85 Mexico City, 1985: Long-Distance Destruction 85 Chile, 1960: the Biggest One 87 Alaska, 1964: Second Biggest One 88 Pacific Northwest: the Upcoming Earthquake 89 Continent-Continent Collision Earthquakes 90 China, Pakistan, and India, 2008, 2005, and 2001: Continent Collision Kills 90 China, 1556: the Deadliest Earthquake 91 The Arabian Plate 92 Continent-Continent Collision Earthquakes 92 Transform-Fault Earthquakes 92 Transform-Fault Earthquakes 93 Haiti, 2010: Earthquakes Don't Kill, **Buildings Do 93** Turkey, 1999: Serial Earthquakes 94 San Andreas Fault Tectonics and Earthquakes 95 A Classic Disaster: The San Francisco Earthquake of 1906 102 Bay Area Earthquakes-Past and Future 102 Summary 105; Terms to Remember 106; Questions for Review 106; Questions for Further Thought 106

CHAPTER 5

Earthquakes Throughout the United States and Canada 107

How Faults Work 108 Elastic Rebound 108 Newer View 108

Thrust-Fault Earthquakes 110
Virginia, 2011: Ancient Faults can
Reactivate 110
Northridge, California, 1994: Compression at the
Big Bend 110
Seattle, Washington 111

Normal-Fault Earthquakes 112 Puget Sound, Washington, 1949, 1965, 2001: Subducting Plates can Crack 112 Neotectonics and Paleoseismology 113 Earthquake Prediction 115 Long-Term Forecasts 115 Short-Term Forecasts 116 Early Warning System 117 Human-Triggered Earthquakes 117 Pumping Fluids Underground 117 Side Note: Perils of Predication: Scientists on Trial 118 Dam Earthquakes 118 Bomb Blasts 119 Earthquake-Shaking Maps 119 Did You Feel It? 119 Shakemaps 119 California Earthquake Scenario 119 Annualized Earthquake Losses 121 Great Shakeout Events 121 Earthquakes in the United States and Canada 121 Western North America: Plate Boundary-Zone Earthquakes 123 Western Great Basin: Eastern California, Western Nevada 124 The Intermountain Seismic Belt: Utah, Idaho, Wyoming, Montana 127 Rio Grande Rift: New Mexico, Colorado, Westernmost Texas, Mexico 129 Intraplate Earthquakes: "Stable" Central United States 130 New Madrid, Missouri, 1811–1812 130 Reelfoot Rift: Missouri, Arkansas, Tennessee, Kentucky, Illinois 132 Ancient Rifts in the Central United States 133 Intraplate Earthquakes: Eastern North America 134 New England 134 St. Lawrence River Valley 134 Charleston, South Carolina, 1886 135 Earthquakes and Volcanism in Hawaii 137 Earthquake in 1975 138 Earthquakes in 2006 138 Summary 139; Terms to Remember 139; Questions for Review 139; Questions for Further Thought 140

CHAPTER 6

Volcanic Eruptions: Plate Tectonics and Magmas 141 How We Understand Volcanic Eruptions 142 Plate-Tectonic Setting of Volcanoes 142 A Classic Disaster: Eruption of Mount Vesuvius, 79 ce 144 Chemical Composition of Magmas 145 Viscosity, Temperature, and Water Content of Magmas 146 In Greater Depth: Minerals and Volcanic Rocks 147 Plate-Tectonic Setting of Volcanoes Revisited 149 How a Volcano Erupts 150 Eruption Styles and the Role of Water Content 150 Some Volcanic Materials 151 The Three Vs of Volcanology: Viscosity, Volatiles, Volume 152 Side Note: How a Geyser Erupts 154 Shield Volcanoes: Low Viscosity, Low Volatiles, Large Volume 155 Flood Basalts: Low Viscosity, Low Volatiles, very Large Volume 156 In Greater Depth: Volcanic Explosivity Index (VEI) 157 Scoria Cones: Medium Viscosity, Medium Volatiles, Small Volume 158 Stratovolcanoes: High Viscosity, High Volatiles, Large Volume 158 Lava Domes: High Viscosity, Low Volatiles, Small Volume 160 Calderas: High Viscosity, High Volatiles, Very Large Volume 161 Side Note: British Airways Flight 9 162 In Greater Depth: Hot Spots 168 A Classic Disaster: Santorini and the Lost Island of Atlantis 169 Summary 169; Terms to Remember 170; Questions for Review 170; Questions for Further Thought 170

CHAPTER 7

Volcano Case Histories: Killer Events 171

Volcanism at Spreading Centers 172 Iceland 172 Volcanism at Subduction Zones 173 Cascade Range, Pacific Coast of United States and Canada 173
In Greater Depth: Rapid Assembly and Rise of Magma 183
Volcanic Processess and Killer Events 183 The Historic Record of Volcano Fatalities 183 Pyroclastic Eruptions 184
A Classic Disaster: Mont Pelée, Martinique, 1902 186 Tsunami 188 Lahars 188 Debris Avalanches 190
Side Note: Death at Ashfall, Nebraska 191

Indirect—Famine 191 Gas 192 Lava Flows 194 VEIs of Some Killer Eruptions 194 Volcano Monitoring and Warning 195 Long Valley, California, 1982 195 Mount Pinatubo, Philippines, 1991 197 Signs of Impending Eruption 197 Volcano Observatories 198 Summary 198; Terms to Remember 199;

Questions for Review 199; Questions for Further Thought 199

CHAPTER 8

Tsunami Versus Wind-Caused Waves 200

Japanese Tsunami, 11 March 2011 201 Tsunami Travel Through the Pacific Ocean 201 Land Subsidence 202

Side Note: Fukushima Daiichi Nuclear Disaster 203 British Columbia, Washington, Oregon, 26 January 1700 203 Waves in Water 204

Wind-Caused Waves 204 Why a Wind-Blown Wave Breaks 204 Rogue Waves 205

In Greater Depth: Deep-Water Wave Velocity, Length, Period, and Energy 206 Tsunami 206 Tsunami Versus Wind-Caused Waves 208

A Classic Disaster: The Chile Tsunami of 1868 210 Tsunami at the Shoreline 210 Earthquake-Caused Tsunami 211 Indian Ocean 26 December 2004 212 Alaska, 1 April 1946: First Wave Biggest 213 Chile, 22 May 1960: Third Wave Biggest 214 Alaska, 27 March 1964: Fifth Wave Biggest 215 Volcano-Caused Tsunami 215 Krakatau, Indonesia, 26-27 August 1883 215 Landslide-Caused Tsunami 216 Volcano Collapses 216 Earthquake-Triggered Movements 217 In Bays and Lakes 219 Seiches 220 Hebgen Lake, Montana, 17 August 1959 220 Tsunami and You 221 Simeulue Island, Indonesia, 26 December 2004 221 Nicaragua, 1 September 1992 221 Humans Can Increase the Hazard 222 Tsunami Warnings 222 Summary 224; Terms to Remember 224; Questions for Review 224; Questions for Further Thought 224 Disaster Simulation Game 225

CHAPTER 9

External Energy Fuels Weather and Climate 226

External Sources of Energy 227 The Sun 227 Solar Radiation Received by Earth 228 Outgoing Terrestrial Radiation 229 Greenhouse Effect 229 Albedo 229 The Hydrologic Cycle 230 Water and Heat 231 In Greater Depth: Water—The Most Peculiar Substance on Earth? 232 Convection 232 Water Vapor and Humidity 232 Latent Heat 233 Adiabatic Processes 233 Lapse Rates 233 Differential Heating of Land and Water 234 Energy Transfer in the Atmosphere 234 Energy Transfer in the World Ocean 234 Layering of the Lower Atmosphere 235 Temperature 235 Pressure 236

Winds 236

Pressure Gradient Force 237

In Greater Depth: Coriolis Effect 238

Rotating Air Bodies 238

General Circulation of the Atmosphere 239

Low Latitudes 240
High Latitudes 240
Middle Latitudes 241
Observed Circulation of the Atmosphere 244

General Circulation of the Oceans 245

Surface Circulation 245
Deep-Ocean Circulation 245

Summary 246; Terms to Remember 247; Questions for Review 247; Questions for Further Thought 247

CHAPTER 10

Tornadoes, Lightning, Heat, and Cold 248

Severe Weather 249 Winter Storms 250 Cold 250 Precipitation 251 Nor'Easters 251

Blizzards 253 Ice Storms 253 Lake-Effect Snow 254 How Thunderstorms Work 255 Lifting of Air 255 Air-Mass Thunderstorms 255

Severe Thunderstorms 257 Supercells 257

Thunderstorms in North America 257

In Greater Depth: Downbursts: An Airplane's Enemy 258 Heavy Rains and Flash Floods 258 Hail 260 Derechos 261 Tornadoes 262 Tornadoes in 2011 262 How Tornadoes Form 262 Regional Scale 262 Supercell Thunderstorm Scale 263 Vortex Scale 265 Tornadoes in the United States and Canada 266 A Classic Disaster: The Tri-State Tornado of 1925 269 Tornado Outbreaks 269 Tornadoes and Cities 271 How a Tornado Destroys a House 272 Tornado Safety 272 Safe Rooms 272 Lightning 272 How Lightning Works 273 Don't Get Struck 274 Heat 275 Heat Wave in Chicago, July 1995 276 City Weather 278 European Heat Waves, 2003 and 2010 278 Summary 278; Terms to Remember 279; Questions for Review 279; Questions for Further Thought 280

CHAPTER 11

Hurricanes 281 Hurricanes 283 How a Hurricane Forms 284 How a Hurricane Works 285 Eyewall and Eye 286 Tornadoes Within Hurricanes 286 Energy Flow in a Hurricane 287 Hurricane Energy Release 287 Hurricane Transition to Post-Tropical Cyclone 287 Hurricane Origins 288 North Atlantic Ocean Hurricanes 289 Cape Verde-Type Hurricanes 290 Caribbean Sea and Gulf of Mexico-Type Hurricanes 293 Hurricane Forecasts 294 How Hurricanes Get their Names 296 Hurricane Trends in the Atlantic Basin 296 Hurricane Damages 298 Storm-Surge Hazards 298 Heavy Rains and Inland Flooding 300 A Classic Disaster: The Galveston Hurricane of 1900 302 Hurricanes and the Gulf of Mexico Coastline 302 Hurricane Katrina, August 2005 302 Hurricanes and the Atlantic Coastline 305 Hurricane Hugo, September 1989 305

The Evacuation Dilemma 305 Reduction of Hurricane Damages 306

In Greater Depth: How to Build a Home Near the Coastline 307 Land-Use Planning 307

Global Rise in Sea Level 308 Hurricanes and the Pacific Coastline 308

Hurricane Iniki, September 1992 308

Cyclones and Bangladesh 309 Summary 310; Terms to Remember 310; Questions for Review 311; Questions for Further Thought 311; Disaster Simulation Game 311

CHAPTER 12

Climate Change 312

Early Earth Climate—An Intense Greenhouse 313 Climate History of Earth: Timescale in Millions of Years 314

In Greater Depth: Equilibrium Between Tectonics, Rock Weathering, and Climate 315 Late Paleozoic Ice Age 315 Late Paleocene Torrid Age 316

In Greater Depth: Oxygen Isotopes and Temperature 318 Late Cenozoic Ice Age 318 Glacial Advance and Retreat: Timescale in Thousands of Years 319 The Last Glacial Maximum 320 Climate Variations: Timescale in Hundreds of Years 322 Shorter-Term Climate Changes: Timescale in Multiple Years 323 El Niño 323 La Niña 325 Pacific Decadal Oscillation 326 Volcanism and Climate 327 Volcanic Climate Effects 328 In Greater Depth: The Mayan Civilization

and Climate Change 329 The Past Thousand Years 330 The 20th Century 331 Solar Energy Variation 331

Side Note: Stradivari Violins 332 Radiative Forcing 332

Greenhouse Gases and Aerosols 332 Water Vapor 332 In Greater Depth: When did Humans Begin Adding to Greenhouse Warming? 333 Carbon Dioxide (CO₂) 334 Methane (CH_4) 334 Nitrous Oxide (N_2O) 335 Ozone (O_3) 335 Chlorofluorocarbons (CFCs) 335 20th-Century Greenhouse Gas Increases 335 Aerosols 335 The 21st Century 335 Global Climate Models 336 Drought and Famine 338 Ice Melting 339 In Greater Depth: Tipping Points 340 Sea-Level Rise 340 In Greater Depth: Lag Times 342 Ocean Changes 343 Signs of Change 344 Mitigation Options 344 Controlling CO₂ Content of Atmosphere 344 Managing Incoming Solar Radiation 345 Fast-Action Strategies 345 Summary 346; Terms to Remember 347; Questions for Review 347; Questions for Further Thought 347

CHAPTER 13

Floods 348

How Rivers and Streams Work 349
Side Note: A Different Kind of Killer Flood 350 The Equilibrium Stream 350
In Greater Depth: Stream Velocity Profile 352 Graded-Stream Theory 352
Side Note: Feedback Mechanisms 354 The Floodplain 354
Flood Frequency 354 Florence, Italy, 1333 and 1966 354 Flood-Frequency Curves 354
In Greater Depth: Constructing Flood-Frequency Curves 356
Flood Styles 357 Flash Floods 357 Regional Floods 361 Societal Responses to Flood Hazards 367 Dams, Reservoirs, and Natural Storage Areas 367 Levees 368 Sandbagging 369 Forecasting 369 Zoning and Land Use 369 Insurance 370 Presidential Disaster Declarations 370 Urbanization and Floods 370 Hydrographs 370 Flood Frequencies 371 Channelization 371 The Biggest Floods 373 Ice-Dam Failure Floods 374 Summary 376; Terms to Remember 377; Questions for Review 377; Questions for Further Thought 377; Disaster Simulation Game 377

CHAPTER 14

Fire 378 Fire 379 What Is Fire? 380 The Need for Fire 381 The Fire Triangle 381 A Classic Disaster: The Burning of Rome, 64 CE 382 The Stages of Fire 382 Side Note: An Ancient View of Fire 383 The Spread of Fire 384 Fuel 384 Wind 385 Topography 385 Fire Behavior 385 The Fuels of Fire 387 Grasses 387 Shrubs 387 Forests 388 Houses 389 Fire Weather and Winds 389 Cold-Front Winds 389 Downslope Winds 390 Local Winds 390 Wind and Fire in the Great Lakes Region 390 Wind and Fire in California 392 Home Design and Fire 395

How Well Have We Learned? 395

Side Note: The Winds of Madness 397

Fire Suppression 398

Yellowstone National Park Wildfire 399

California Versus Baja California: Pay Now or Pay Later 400

The Western and Southern United States in 2000 402

Prescribed Fires 403

Wildfires in Australia 403

The Similarities of Fire and Flood 405 Summary 405; Terms to Remember 406; Questions for Review 406; Questions for Further Thought 406; Disaster Simulation Game 406

CHAPTER 15

Mass Movements 407 The Role of Gravity in Mass Movements 408 Creep 409 External Causes of Slope Failures 410 In Greater Depth: Energy, Force, Work, Power, and Heat 411 Water in its External Roles 412 Internal Causes of Slope Failures 412 Inherently Weak Materials 412 Water in Its Internal Roles 413 In Greater Depth: Analysis of Slope Stability 415 Decreases in Cohesion 415 A Classic Disaster: Vaiont Landslide. Italy, 1963 416 Adverse Geologic Structures 417 Triggers of Mass Movements 418 Classification of Mass Movements 418 Falls 418 Yosemite National Park, California 419 Slides 419 Rotational Slides 420 Translational Slides 422 Flows 424 Portuguese Bend, California, Earthflow 424 La Conchita, California, Slump and Debris Flows, 1995 and 2005 426 Long-Runout Debris Flows 426 Snow Avalanches 431 Submarine Mass Movements 433

Mitigation 434 Reshaping Topography 434 Strengthening Slopes 434 Draining Water 435 Controlling Erosion 436 Subsidence 437 Catastrophic Subsidence 437 Slow Subsidence 437

In Greater Depth: How to Create a Cave 438

Summary 441; Terms to Remember 441; Questions for Review 441; Questions for Further Thought 442

CHAPTER 16

Coastal Processes and Hazards 443

Sand 444

Summer Versus Winter Beaches 445 Waves 445

Rip Currents 445

Side Note: Shark-Attack Deaths 447 Wave Refraction 447 Longshore Drift 447

Tides 448

Tidal Bores 448

Coastal-Control Structures 448

In Greater Depth: Gravity and Tides 449 Seawalls 449

Cliff Armoring 450

Groins and Jetties 451

Breakwaters 452

Massive Structures in Future 452

Side Note: You Can Never Do Just One Thing 453 Mother Nature At Work 453

Summary 454; Terms to Remember 454; Questions for Review 454; Questions for Further Thought 454

CHAPTER 17

Impacts with Space Objects 455

Energy and Impacts 456 Impact Scars 457 Sources of Extraterrestrial Debris 458 Asteroids 458

Side Note: Dwarf Planets 459 Comets 460 Rates of Meteoroid Influx 462 In Greater Depth: Shoemaker-Levy 9 Comet Impacts on Jupiter 463 Cosmic Dust 464 Shooting Stars 464 Meteorites 464 The Crater-Forming Process 465 Crater-Forming Impacts 467 Meteor Crater, Arizona 468 Impact Origin of Chesapeake Bay 469 The End Cretaceous Impact 469 Evidence of the End Cretaceous Impact 471 Site of the End Cretaceous Impact 471 Size and Velocity of Impactor 471 Angle of Impact 471 Problems for Life from the End Cretaceous Impact 471 Biggest Events of the 20th and 21st Centuries 472 Tunguska, Siberia, 1908 472 Biggest "Near Events" 474 Frequency of Large Impacts 474 Lifetime Risks of Impact 475 Prevention of Impacts 476 Summary 477; Terms to Remember 478; Questions for Review 478; Questions for Further Thought 478

Epilogue: Mass Extinctions 479

The Fossil Record 479 Mass Extinctions 480

In Greater Depth: Causes of Mass Extinctions 482 The Current Mass Extinction 482

In Greater Depth: La Brea Tar Pits, Metropolitan Los Angeles 484

Glossary G-1 Credits C-1 Index I-1

Preface

Why Study Natural Disasters?

Natural disasters occur every day and affect the lives of millions of people each year. Many students have been affected by earthquakes or tornadoes or hurricanes or floods or landslides or wildfires or other events. They are interested in lectures that explain these processes, and lively discussions commonly ensue.

During decades of teaching courses at San Diego State University, I found that students have an innate curiosity about "death and destruction"; they want to know why natural disasters occur. Initiation of a Natural Disasters course led to skyrocketing enrollments that now exceed 5,000 students per year. Some of these experiences are described in a *Journal of Geoscience Education* article by Pat Abbott and Ernie Zebrowksi [v 46 (1998), pp. 471–75].

Themes and Approach

This textbook focuses on explaining how the normal processes of the Earth concentrate their energies and deal heavy blows to humans and their structures. The following themes are interwoven throughout the book:

- · Energy sources underlying disasters
- Plate tectonics
- · Climate change
- · Earth processes operating in rock, water, and atmosphere
- Significance of geologic time
- · Complexities of multiple variables operating simultaneously
- · Detailed and interesting case histories

New to This Edition

- Many of the Tables and Figures have been updated and more than 60 new ones have been added.
- Chapter 1: Extensive updating of all disaster and demographic data.
- Chapter 2: Isostasy coverage expanded with new figure.

- Chapter 3: New In Greater Depth section compares seismic waves of earthquakes versus nuclear bomb blast waves.
- Chapter 4: Expanded text on 2011 Japan earthquake; added the 2015 Nepal earthquake; rewrite earthquakes in the Holy Land.
- Chapter 5: New section on earthquake early warning system; expanded section on human-triggered earthquakes, fracking and the U.S. economy; added *Side Note* explaining trial of Italian scientists over lack of warning before L'Aquila earthquake.
- Chapter 6: Major expansion of flood basalts to include their role in mass extinctions; major rewrite of *Side Note* How a Geyser Erupts with new data from Old Faithful, new photo and new figure.
- Chapter 7: Describe surprise eruption and deaths on Mount Ontake, Japan; Add new *In Greater Depth* explaining new understanding of the rapid assembly and rise of magma bodies.
- Chapter 8: Expand description of 2011 Japanese tsunami.
- Chapter 10: New images of tornadoes, hail, lightning.
- Chapter 11: Expands on Hurricane Sandy and transformation to a post-tropical cyclone. Adds *In Greater Depth* on How to Build a Home Near the Coastline.
- Chapter 12: Covers IPCC Assessment Report 5. Expanded discussion of Arctic Ocean sea ice. Added 21st-century sea-level rise, ocean acidification and fisheries.
- Chapter 13: Major rewrite of Red River of the North. Increased discussion of runoff reduction.
- Chapter 14: Adds information about houses as fuel.
- Chapter 15: Adds coverage of Oso, Washington landslide and debris flow. Expanded discussion of landslide mitigation: reshaping topography; strengthening slopes; draining water.
- Chapter 16: Adds deaths by shark bite. Building of massive structures to protect U.S. cities from sea-level rise versus Maldives protected by Mother Nature.
- Chapter 17: Cover Chelyabinsk meteor explosion. First landings on planets, their moons; asteroid; comet.
- Epilogue: Expansion of causes of mass extinctions. Added text on Australia and New Zealand.

Acknowledgments

I am deeply appreciative of the help given by others to make this book a reality. The photograph collection in the book is immeasurably improved by the aerial photographs generously given by the late John S. Shelton, the greatest geologist photographer of them all. Please see John's classic book *Geology Illustrated*.

The quality of the book was significantly improved by the insights provided by comments from the following reviewers:

Baylor University, John Dunbar California State Polytechnic University-Pomona, Jon Nourse California State University-Fullerton, Stephen I. Wareham California State University-Los Angeles, Hassan Rezaie Boroon California State University, Los Angeles, Richard W. Hurst California State University, Sacramento, Lisa Hammersley Chandler-Gilbert Community College, John Dassinger Colby College, James Rodger Fleming College of Southern Idaho, Shawn P. Willsey Dartmouth College, Leslie Sonder Erie Community College, Buffalo State College, Karen S. Wehn Fairleigh Dickinson University, Edward Catanzaro Fort Lewis College, David Gonzales Grand Valley State University, Patrick Colgan Illinois State University, Robert S. Nelson Indiana University, Bingming Shen-Tu Lindenwood University, Sandra Allen Manchester Community College, Eszter Samodai Minnesota State University-Mankato, Cecil S. Keen North Hennepin Community College, John Dooley Northeastern University, Jennifer Cole Northeastern University, Langdon D. Clough Penn State University-Altoona, Timothy J. Dolney Pennsylvania State University, Kevin P. Furlong Radford University, Jonathan Tso Rio Hondo Junior College, Michael Forrest Salisbury University, Brent R. Skeeter San Diego State University, Jim Rickard San Diego State University, Victor E. Camp San Francisco State University, Bridget James San Francisco State University, Mary Leech San Francisco State University, Oswaldo Garcia Sonoma State University, Terry Wright Southeast Arkansas University, Steven Sumner Southeast Missouri State University, Ernest L. Kern St. Cloud State University, Alan Srock

SUNY-Stony Brook, Christiane Stidham Texas State University, Philip Suckling The Arizona Geological Survey, Michael Conway The Ohio State University, Michael Barton Tulane University, Stephen A. Nelson University at Albany, Michael G. Landin University of British Columbia, Roland Stull University of California-Santa Barbara, Cathy Busby University of California Santa Cruz, Thorne Lay University of California–Davis, John F. Dewey University of California-Riverside, Peter Sadler University of California-San Diego, Gabi Laske University of Colorado-Boulder, Charles R. Stern University of Colorado-Colorado Springs, Paul K. Grogger University of Colorado, Alan Lester University of Illinois at Urbana–Champaign, Wang-Ping Chen University of Kansas, David Braaten University of Kansas, Don Steeples University of Kentucky-Lexington, Kevin Henke University of Michigan, Youxue Zhang University of Nebraska at Kearney, Jeremy S. Dillon University of Nebraska-Kearney, A. Steele Becker University of Nebraska-Kearney, Jean Eichhorst University of Nebraska-Kearney, Stanley Dart University of Nebraska-Kearney, Vijendra Boken University of North Carolina-Greensboro, John Hidore University of Oklahoma, Judson Ahern University of Portland, Robert Butler University of Southern California, John P. Wilson University of Wisconsin-LaCrosse, George Hupper Utah State University-Logan, Sue Morgan Washington University-St. Louis, Carol Prombo Yale University, David Bercovici

Special thanks to the following individuals who wrote and/or reviewed learning goal-oriented content for **LearnSmart**.

California State University–Sacramento, Lisa Hammersley Northern Arizona University, Sylvester Allred Roane State Community College, Arthur C. Lee

I sincerely appreciate the talents and accomplishments of the McGraw-Hill professionals in Dubuque who took my manuscript and produced it into this book. For the shortcomings that remain in the book, I alone am responsible. I welcome all comments, pro and con, as well as suggested revisions.

Pat Abbott professor_pat_abbott@yahoo.com



Required=Results

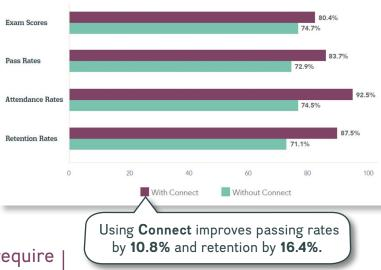


McGraw-Hill Connect[®] Learn Without Limits

Connect is a teaching and learning platform that is proven to deliver better results for students and instructors.

Connect empowers students by continually adapting to deliver precisely what they need, when they need it and how they need it, so your class time is more engaging and effective.

88% of instructors who use **Connect** require it; instructor satisfaction **increases** by 38% when **Connect** is required.



B 29.5%

40

C 25.6%

60

Course outcomes improve with Connect.

Connect helps students achieve better grades

20

Based on McGraw-Hill Education Connect Effectiveness Study 2013

With

Without

Connect

0

Analytics-

Connect Insight[®]

Connect Insight is Connect's new one-of-a-kind visual analytics dashboard—now available for both instructors and students—that provides at-a-glance information regarding student

performance, which is immediately actionable. By presenting assignment, assessment, and topical performance results together with a time metric that is easily visible for aggregate or individual results, Connect Insight gives the user the ability to take a just-intime approach to teaching and learning, which was never before available. Connect Insight presents data that empowers students and helps instructors improve class performance in a way that is efficient and effective.

Students can view their results for any **Connect** course.

80

100

Mobile-

Connect's new, intuitive mobile interface gives students and instructors flexible and convenient, anytime–anywhere access to all components of the Connect platform.



Adaptive



THE FIRST AND ONLY **ADAPTIVE READING EXPERIENCE** DESIGNED TO TRANSFORM THE WAY STUDENTS READ


More students earn **A's** and **B's** when they use McGraw-Hill Education **Adaptive** products.

SmartBook[®]

Proven to help students improve grades and study more efficiently, SmartBook contains the same content within the print book, but actively tailors that content to the needs of the individual. SmartBook's adaptive technology provides precise, personalized instruction on what the student should do next, guiding the student to master and remember key concepts, targeting gaps in knowledge and offering customized feedback, driving the student toward comprehension and retention of the subject matter. Available on smartphones and tablets, SmartBook puts learning at the student's fingertips—anywhere, anytime.

Over **4 billion questions** have been answered making McGraw-Hill Education products more intelligent, reliable & precise.

SMARTBOOK[®]



ducation

External Energy

Prologue: Energy Flows

LEARNING OUTCOMES

Earth is a planet with varied flows of energy that can cause problems for humans. After studying the Prologue you should

- know the main flows of energy on Earth.
- comprehend how internal energy creates land.
- understand how external energy destroys land.
- be familiar with the rock cycle.

Disasters occur where and when Earth's natural processes concentrate energy and then release it, killing life and causing destruction. Our interest is especially high when this energy deals heavy blows to humans. As the growth of the world's population accelerates, more and more people find themselves living in close proximity to Earth's most hazardous places. The news media increasingly present us with vivid images and stories of the great losses of human life and destruction of property caused by natural disasters. As the novelist Booth Tarkington remarked: "The history of catastrophe is the history of juxtaposition."*

To understand the natural processes that kill and maim unwary humans, we must know about the energy sources that fuel them. Earth is an active planet with varied flows of energy from: (1) Earth's interior, (2) the Sun, (3) **gravity**, and (4) impacts with **asteroids** and **comets**.

Internal energy flows unceasingly from Earth's interior toward the surface. The interior of the Earth holds a tremendous store of heat accumulated from the initial impacts that formed our planet and from the heat released by the ongoing decay of **radioactive isotopes**. Over short time spans, internal energy is released as eruptions from **volcanoes** and as **seismic waves** from **earthquakes**. Over longer intervals of geologic time, the flow of internal energy has produced our **continents**, oceans, and **atmosphere**. On a planetary scale, this outflow of internal energy causes continents to drift and collide, thus constructing mountain ranges and elevated plateaus.

External energy is delivered by the Sun. About a quarter of the Sun's energy that reaches Earth evaporates and lifts water into the atmosphere. At the same time, the constant



Earth, the Blue Marble as seen from Apollo 17 in 1972. NASA.

pull of gravity helps bring atmospheric moisture down as snow and rain. On short timescales, these processes bring us **hail, lightning, tornadoes, hurricanes,** and floods. Solar energy is also stored in plant tissue to be released later as fire. On a long timescale, the Sun and gravity power the agents of **erosion—glaciers,** streams, underground waters, winds, ocean waves and currents—that wear away the continents and dump their broken pieces and dissolved remains into the seas. Solar radiation is the primary energy source because it evaporates and elevates water, but gravity is the immediate force that drives the agents of erosion.

Gravity is an attractional force between bodies. At equal distances, the greater the mass of a body, the greater its gravitational force. The relatively great mass of the Earth has powerful effects on smaller masses such as ice and rock, causing ice to flow as avalanches and hillsides to fail in landslides and **debris flows.**

An energy source for disasters arrives when visitors from outer space—asteroids and comets—impact Earth. Impacts were abundant early in Earth's history. In recent times, collisions with large bodies have become infrequent. However, asteroids and comets traveling at velocities in excess of 30,000 mph occasionally slam into Earth, and their deep impacts have global effects on life.

The sequence of chapters in this book is based on energy sources, in the following order: Earth's internal energy, external energy supplied by the Sun, gravity, and impacts with space objects.



Earth's internal energy fuels volcanism, as well as providing the energy for earthquakes. Here, Iava flows from the Pu'u O'o-Kupaianaha eruption in Hawaii meet the ocean, 18 August 2010. Michael Poland/U.S. Geological Survey.



External energy from the Sun fuels tornadoes, as well as hurricanes, floods, and wildfires. Here, a powerful tornado spins down from a supercell thunderstorm and travels along an Oklahoma road. © 2010 Willoughby Owen/Getty Images RF.



The pull of gravity brings down hillsides. This earthquaketriggered debris flow destroyed homes and killed 585 people in Santa Tecla, El Salvador on 13 January 2001. Ed Harp/U.S. Geological Survey.

Processes of Construction versus Destruction

Another way to look at energy flow on Earth is by understanding the rock cycle and the construction and destruction of land (continents). Energy flowing up from Earth's interior melts rock that rises as **magma** and then cools and crystallizes to form **igneous rocks**; they are **plutonic rocks** if they solidify at depth or **volcanic rocks** if they cool and harden at the surface. These newly formed rocks help create new land. Igneous-rock formation is part of the internal energy–fed **processes of construction** that create and elevate landmasses.

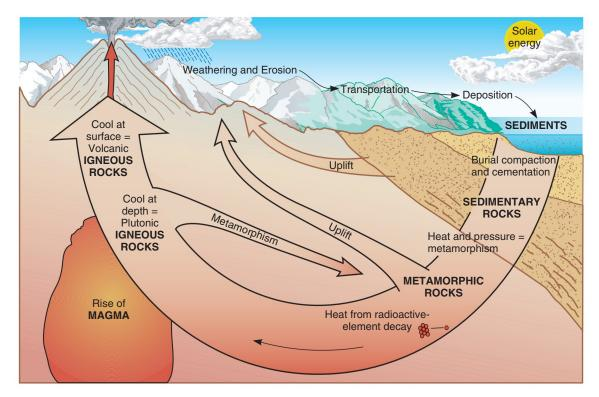
At the same time, the much greater flow of energy from the Sun, working with gravity, brings water that weathers the igneous rocks exposed at or near the surface and breaks them down into **sediments**. **Physical weathering** disintegrates rocks into **gravel** and **sand**, while **chemical weathering** decomposes rock into **clay minerals**. The sediments are eroded, transported mostly by water, and then deposited in topographically low areas, ultimately the



High-velocity comets and asteroids can impact the Earth and kill life worldwide. Here the Comet Lovejoy nears Earth's horizon behind airglow in the night sky. Photo by NASA astronaut Dan Burbank from the International Space Station on 22 December 2001.

ocean. These external, energy-fed **processes of destruction** work to erode the lands and dump the debris into the oceans.

These land-building and land-destroying processes result from Earth's energy flows that create, transform, and destroy rocks as part of the rock cycle. Think about the incredible amount of work done by the prodigious flows of energy operating over the great age of Earth. There is a long-term conflict raging between the internal-energypowered processes of construction, which create and elevate landmasses, and the external-energy-powered processes of destruction, which erode the continents and dump the continental debris into the ocean basins. Visualize this: If the interior of Earth cooled and the flow of internal energy stopped, mountain building and uplift also would stop; then the ongoing solar-powered agents of erosion



The rock cycle. Follow the cycle clockwise beginning in the lower left. Magma cools and solidifies to form igneous rocks. Rocks exposed at Earth's surface break down and decompose into sediments (e.g., gravel, sand, clay), which are transported, deposited, and hardened into sedimentary rock. With increasing burial depth, temperature and pressure increase, causing changes (or metamorphosis) of rocks into metamorphic rocks.

would reduce the continents to sea level in just 45 million years. There would be no more continents, only an oceancovered planet.

Think about the timescales involved in eliminating the continents. At first reading, 45 million years of erosion may seem like an awfully long time, but the Earth is more than 4.5 billion years old. The great age of Earth indicates that erosion is powerful enough to have leveled the continents about 100 times. This shows the power of the internal processes of construction to keep elevating old continents and adding new landmasses. And woe to human and other life-forms that get too close to these processes of construction and destruction, for this is where natural disasters occur.

Terms to Remember

asteroid 1 atmosphere 1 chemical weathering 3 clay minerals 3 comet 1 continent 1 debris flow 1 earthquake 1 erosion 1 glacier 1 gravel 3 gravity 1 hail 1 hurricane 1 igneous rock 3 lightning 1 magma 3 physical weathering 3 plutonic rocks 3 processes of construction 3 processes of destruction 3 radioactive isotope 1 sand 3 sediment 3 seismic wave 1 tornado 1 volcanic rocks 3 volcano 1

CHAPTER 1

Natural Disasters and the Human Population

"Mankind was destined to live on the edge of perpetual disaster. We are mankind because we survive."

-JAMES A. MICHENER, 1978, CHESAPEAKE., RANDOM HOUSE



The world population of humans continues to increase exponentially. Photo of shopping area in New Delhi, India. © Dr. Parvinder Sethi

LEARNING OUTCOMES

The human population is growing rapidly. Natural disasters are causing great numbers of deaths and economic losses. After studying this chapter you should

- recognize the differences between a natural hazard, a natural disaster and a great natural disaster.
- be familiar with the processes that cause the deadliest natural disasters.
- understand the relationship between frequency and magnitude of natural disasters.
- know the size of the human population.
- understand the significance of exponential growth.
- recognize the demographic transition of human populations.
- be able to explain the concept of carrying capacity.

OUTLINE

- Great Natural Disasters
- Human Fatalities and Economic Losses in Natural Disasters
- Natural Hazards
- Overview of Human Population
- Future World Population
- Carrying Capacity

n 2013, there were 150 **natural disasters** that claimed 20 or more human lives. They were primarily caused by **earthquakes, hurricanes** (= **cyclones** = **typhoons**), floods, winter storms and heat waves; they killed more than 20,000 people. The 16 deadliest events are listed in table 1.1. As horrible as the 2013 death total is, it is markedly less than in 2010, when about 286,000 people were killed in two events alone (Haiti earthquake: 230,000; Russian heat wave: 56,000). All these disasters were the result of natural processes operating at high **energy** levels for brief times in restricted areas.

Great Natural Disasters

The Japan earthquake and tsunami in 2011, the Haiti earthquake in 2010 and the Myanmar cyclone and China earthquake in 2008 combined to kill almost 500,000 people. They are examples of **great natural disasters:** these events so overwhelm regions that international assistance is needed to rescue and care for people, clean up the destruction, and begin the process of reconstruction. Great natural disasters commonly kill thousands of people, leave hundreds of thousands homeless, and overwhelm the regional economy.

Today, in earthquake-active areas of the world, several hundred million people live in buildings that will collapse during a strong earthquake. An earthquake killing more than 100,000 people could happen any day in Teheran, Iran; in Istanbul, Turkey; or in other large cities. Today, people by the millions are moving to the ocean shores, where they can be hit by tsunami, hurricanes, and floods. We need to learn how to build disaster-resistant communities to lessen the human fatalities and economic losses resulting from natural disasters.

Human Fatalities and Economic Losses in Natural Disasters

The 40 deadliest disasters in the 44-year period from 1970 to 2013 are shown in table 1.2. The most frequent megakillers were earthquakes (25) and hurricanes (8). Notice that 27 of the 40 worst natural disasters occurred in a belt running from China and Bangladesh through India and Iran to Turkey. Nine happened in the Americas but none were in the United States or Canada.

What is the correlation between human population density and the number of natural-disaster deaths? The data of table 1.2 paint a clear picture: densely populated Asia dominates the list of fatalities. The Asian experience offers a sobering view of what may befall the global population of humans if we continue our rapid growth. Where humans

TABLE 1.1								
The 16 Deadliest Natural Disasters in 2013								
Fatalities	Date	Event	Country					
7,345	11 Aug	Typhoon Haiyan	Philippines					
5,748	14 Jun	Floods	India					
760	6 Aug	Heat wave	United Kingdom					
531	1 Apr	Heat wave	India					
399	24 Sep	Earthquake	Pakistan					
388	1 Jan	Cold wave	India, Bangladesh					
275	24 Aug	Cold wave	Peru					
246	17 Jan	Floods	Mozambique, Zimbabwe					
234	1 Aug	Floods	Pakistan					
230	15 Oct	Earthquake	Philippines					
218	15 Sep	Floods	Cambodia, Vietnam					
217	20 Apr	Earthquake	China					
200	5 Jul	Floods	China					
174	9 Jul	Floods	India					
169	13 Sep	Hurricane Manuel	Mexico					
162	8 Nov	Cyclone	Somalia					
17.296 To	tal deaths							

17,296 Total deaths

Source: Data from Swiss Reinsurance Company (2014).

are concentrated, disasters can kill many more people during each high-energy event.

THE ROLE OF GOVERNMENT IN NATURAL-DISASTER DEATH TOTALS

As the global population of humans increases, the number of deaths by natural disasters is expected to rise, but the relationship has complexities. Analyses by Gregory van der Vink and students at Princeton University show that between 1964 and 1968, about 1 person in 10,000 was killed by a natural disaster. Between 2000 and 2004, even though the population of humans doubled, the death rate by natural disaster dropped to about 1 person in 100,000. Yet, great natural disasters still result in horrific death totals in some countries. What relationships, in addition to population size, explain the locations of great natural disasters? Van der Vink and students compared natural-disaster deaths to the levels of democracy and economic development within 133 nations with populations greater than 1 million that

TABLE 1.2

The 40 Deadliest Natural Disasters, 1970–2013

Fatalities	Date/Start	Event	Country
300,000	14 Nov 1970	Hurricane (Bhola)	Bangladesh
255,000	28 Jul 1976	Earthquake (Tangshan)	China
245,000	26 Dec 2004	Earthquake and tsunami	Indonesia, Sri Lanka, India, Thailand
230,000	12 Jan 2010	Earthquake	Haiti
140,000	2 May 2008	Hurricane Nargis	Myanmar
140,000	29 Apr 1991	Hurricane Gorky	Bangladesh
88,000	8 Oct 2005	Earthquake	Pakistan
87,500	12 May 2008	Earthquake	China
66,000	31 May 1970	Earthquake and debris flow (Nevados Huascaran)	Peru
55,630	15 Jun 2010	Heat wave and fire	Russia
50,000	21 Jun 1990	Earthquake (Gilan)	Iran
35,000	Aug 2003	Heat wave	Europe
27,000	26 Dec 2003	Earthquake (Bam)	Iran
25,000	7 Dec 1988	Earthquake	Armenia
25,000	16 Sep 1978	Earthquake (Tabas)	Iran
23,000	13 Nov 1985	Volcanic eruption and mudflows (Nevado del Ruiz)	Colombia
22,000	4 Feb 1976	Earthquake	Guatemala
20,103	26 Jan 2001	Earthquake (Gujarat)	India
19,184	11 Mar 2011	Earthquake and tsunami	Japan
19,118	17 Aug 1999	Earthquake (Izmit)	Turkey
18,000	15 Dec 1999	Flooding and debris flows	Venezuela
15,000	19 Sep 1985	Earthquake (Mexico City)	Mexico
15,000	1 Sep 1978	Floods (monsoon rains in north)	India
15,000	29 Oct 1999	Hurricane (Orissa)	India
11,000	22 Oct 1998	Hurricane Mitch	Honduras
11,000	25 May 1985	Hurricane	Bangladesh
10,800	31 Oct 1971	Floods	India
10,000	20 Nov 1977	Hurricane (Andhra Pradesh)	India
9,500	30 Sep 1993	Earthquake (Marashtra state)	India
8,000	16 Aug 1976	Earthquake (Mindanao)	Philippines
7,345	8 Nov 2013	Hurricane Haiyan	Philippines
6,425	17 Jan 1995	Earthquake (Kobe)	Japan
6,304	5 Nov 1991	Typhoons Thelma and Uring	Philippines
5,778	21 May 2006	Earthquake	Indonesia
5,748	14 Jun 2013	Floods	India
5,422	30 Jun 1976	Earthquake (West Irian)	Indonesia
5,374	10 Apr 1972	Earthquake (Fars)	Iran
5,300	28 Dec 1974	Earthquake	Pakistan
5,112	15 Nov 2001	Floods and debris flows	Brazil
5,000	23 Dec 1972	Earthquake (Managua)	Nicaragua
 2,053,643 To	otal deaths		

Source: Data from Swiss Reinsurance Company (2014).

experienced five or more natural disasters between 1964 and 2004. Democracy is assessed by the World Bank's Democracy Index, and economic development by gross domestic product (GDP).

The Princeton researchers state that more than 80% of deaths by natural disasters between 1964 and 2004 took place in 15 nations, including China, Bangladesh, and Indonesia. For these 15 countries, 87% are below the median democracy index and 73% are below the median GDP. The correlation between high GDP and low death totals shows exceptions in Iran and Venezuela, two oilrich nations with significant GDP but low democracy indices. These exceptions suggest a greater importance for democracy than GDP: the stronger the democracy index, the lower the death totals from natural disasters. The mega-killer natural disasters of recent years fit this trend also: Pakistan earthquake in 2005 (88,000 dead), Myanmar cyclone in 2008 (140,000 dead), China earthquake in 2008 (87,500 dead), and Haiti earthquake in 2010 (230.000 dead).

In a thought-provoking paragraph in their conclusion, van der Vink and students state: "Deaths from natural disasters can no longer be dismissed as random acts of nature. They are a direct and inevitable consequence of high-risk land use and the failures of government to adapt or respond to such known risks."

HUMAN RESPONSES TO DISASTER

Decades of social science research help us understand how most human beings react to natural disasters, and the news is good. Our behavior in ordinary times changes following disasters. In day-to-day life, most people are primarily concerned with their own needs and those of their immediate families; other relationships tend to be more superficial. After a natural disaster, many people change from inward-directed concerns to outward-directed actions. After an initial response of shock and disbelief, our emotions of sympathy and empathy tend to dominate. Personal priorities may be set aside and humanitarian and community-oriented actions take over. People reach out to others; they give aid and comfort to strangers; they make great efforts to provide help. Following a natural disaster, people become better connected and cohesive; they experience a heightened and compelling desire to add to the common good.

ECONOMIC LOSSES FROM NATURAL DISASTERS

The deaths and injuries caused by natural disasters grab our attention and squeeze our emotions, but in addition, there are economic losses. The destruction and disabling of buildings, bridges, roads, power-generation plants, and transmission systems for electricity, natural gas, and water, plus all the other built works of our societies, add up to a huge dollar cost. But the economic losses are greater than just damaged structures; industries and businesses are knocked out of operation, causing losses in productivity and wages for employees left without places to work.

In 2013 there were 308 natural and human-caused disasters with losses greater than US\$95 million. The total economic losses were around US\$140 billion. This is well below the inflation-adjusted 10-year average of US\$190 billion.

Insured Portion of Economic Losses

The 40 greatest disasters between 1970 and 2013 from the insurance company perspective of dollar losses are listed in table 1.3. Notice that 39 of the 40 most expensive disasters were due to natural processes. The list of most expensive events is dominated by weather events (32 of 40), whereas earthquakes contributed seven. Compare the events on the 40 deadliest disasters list (see table 1.2) with table 1.3.

The locations of the worst dollar-loss disasters for the insurance industry (table 1.3) are different from the worst locations for fatalities (see table 1.2). The highest insurance dollar losses occurred in the United States (24 of 40), Europe (7), and Japan (5). Wealthy countries are better insured and their people live in safer buildings.

The extent of economic and insured losses may take years to become known. For example, the insured losses from the January 1994 Northridge earthquake were listed at \$2.8 billion in February 1994, but they grew to \$10.4 billion in January 1995 and increased to \$15.3 billion in April 1998.

Natural Hazards

Many sites on Earth have not had a natural disaster in recent time, but are hazardous nonetheless. **Natural hazards** may be assessed as the probability of a dangerous event occurring. For example, people migrate and build next to rivers that are likely to flood, on the shoreline of the sea awaiting a powerful storm, and on the slopes of volcanoes that will eventually erupt. Decades, or even centuries, may pass with no great disasters, but the hazard remains.

Sites with natural hazards must be studied and understood. Their risks must be evaluated. Then we can try to prevent natural hazards from causing natural disasters. Remember: *Natural hazards are inevitable, but natural disasters are not*.

In the process of **mitigation**, we make plans and take actions to eliminate or reduce the threat of future death and destruction when natural hazards suddenly become great threats. The mitigating actions taken to protect us may be engineering, physical, social, or political.

Another need for mitigation occurs after great disasters, because people around the world tend to reoccupy the same site after a disastrous event is done. Earthquakes knock cities down, and then the survivors may use the same bricks

The 40 Costliest Insurance Disasters, 1970–2013							
Fatalities	Date/Start	Event	Country				
1,836	29 Aug 2005	Hurricane Katrina	USA				
19,184	11 Mar 2011	Earthquake and tsunami	Japan				
237	24 Oct 2012	Hurricane Sandy	USA				
43	24 Aug 1992	Hurricane Andrew	USA				
2,982	11 Sep 2001	Terrorist attack	USA				
61	17 Jan 1994	Earthquake (Northridge)	USA				
136	6 Sep 2008	Hurricane Ike	USA				
181	2 Sep 2004	Hurricane Ivan	USA				
815	27 Jul 2011	Floods (monsoon)	Thailand				
181	22 Feb 2011	Earthquake	New Zealand				
35	16 Oct 2005	Hurricane Wilma	USA				
34	20 Sep 2005	Hurricane Rita	USA				
123	15 Jul 2012	Drought (corn belt)	USA				
24	11 Aug 2004	Hurricane Charley	USA				
51	-	•	Japan				
71	<u>^</u>	• •	USA				
562	27 Feb 2010	e	Chile				
95	25 Jan 1990	Winter Storm Daria	Europe				
110	25 Dec 1999	Winter Storm Lothar	Europe				
		Tornadoes (Alabama)	USA				
155			USA				
54	•	, , , , , , , , , , , , , , , , , , ,	Europe				
		•	Europe				
		Hurricane Frances	USA				
	-		USA				
	22 Aug 2011		USA				
	-		Europe				
			Japan				
_		• •	New Zealand				
600	_	-	USA, Caribbea				
	<u>^</u>	-	USA				
		•	USA, Haiti				
	<u>^</u>		Japan				
	_		USA				
	-		USA				
	•		Europe				
			USA, Bahamas				
	<u>^</u>		USA				
		^	Japan				
		-	France, Spain				
	1,836 19,184 237 43 2,982 61 136 181 815 181 35 34 123 24 51 71 562 95 110 354 155	1,83629 Aug 200519,18411 Mar 201123724 Oct 20124324 Aug 19922,98211 Sep 20016117 Jan 19941366 Sep 20081812 Sep 200481527 Jul 201118122 Feb 20113516 Oct 20053420 Sep 200512315 Jul 20122411 Aug 20045127 Sep 19917115 Sep 198956227 Feb 20109525 Jan 199011025 Dec 199935422 Apr 201115520 May 20115418 Jan 20072215 Oct 19873826 Aug 20046317 Oct 19895522 Aug 20116426 Feb 19902622 Sep 19994 Sep 201060020 Sep 1998415 Jun 20013,03413 Sep 2004456 Sep 200413526 Aug 2008452 May 20032527 July 20137010 Sep 1999594 Oct 19956,42517 Jan 1995	1.836 29 Aug 2005 Hurricane Katrina 19,184 11 Mar 2011 Earthquake and tsunami 237 24 Oct 2012 Hurricane Sandy 43 24 Aug 1992 Hurricane Andrew 2,982 11 Sep 2001 Terrorist attack 61 17 Jan 1994 Earthquake (Northridge) 136 6 Sep 2008 Hurricane Ike 181 2 Sep 2004 Hurricane Ivan 815 27 Jul 2011 Floods (monsoon) 181 2 Sep 2005 Hurricane Wilma 34 20 Sep 2005 Hurricane Charley 34 20 Sep 2005 Hurricane Charley 51 27 Sep 1991 Typhoon Mireille 71 15 Sep 1989 Hurricane Hugo 562 27 Feb 2010 Earthquake 95 25 Jan 1990 Winter Storm Daria 110 25 Dec 1999 Winter Storm Cuthar 354 22 Apr 2011 Tornadoes (Missouri) 54 18 Jan 2007 Winter Storm Wivian 25 20 May 2011 Tornadoe				

Source: Data after Swiss Reinsurance Company (2014).